
San Joaquin Basin-wide Feasibility Study Update

April 29, 2015

Presented by: Eric Tsai *DWR, San Joaquin BWFS Planning Lead*

Upper San Joaquin Regional Flood Management Planning Program Meeting

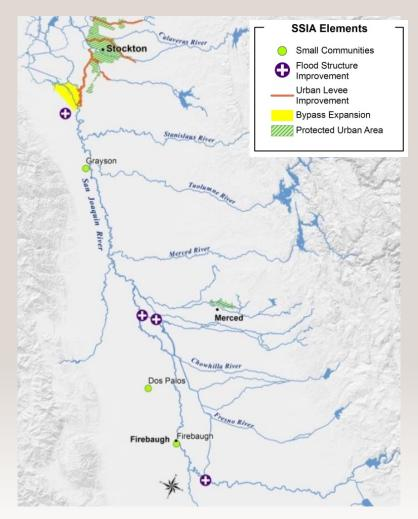






[TRACKING NUMBER]

CVFPP Background





2017 ROADMAP

Basin-Wide Feasibility Studies Sacramento and San Joaquin River **Basins**

Central Valley Flood System Conservation Strategy

Locally-led Regional Flood Management Plans



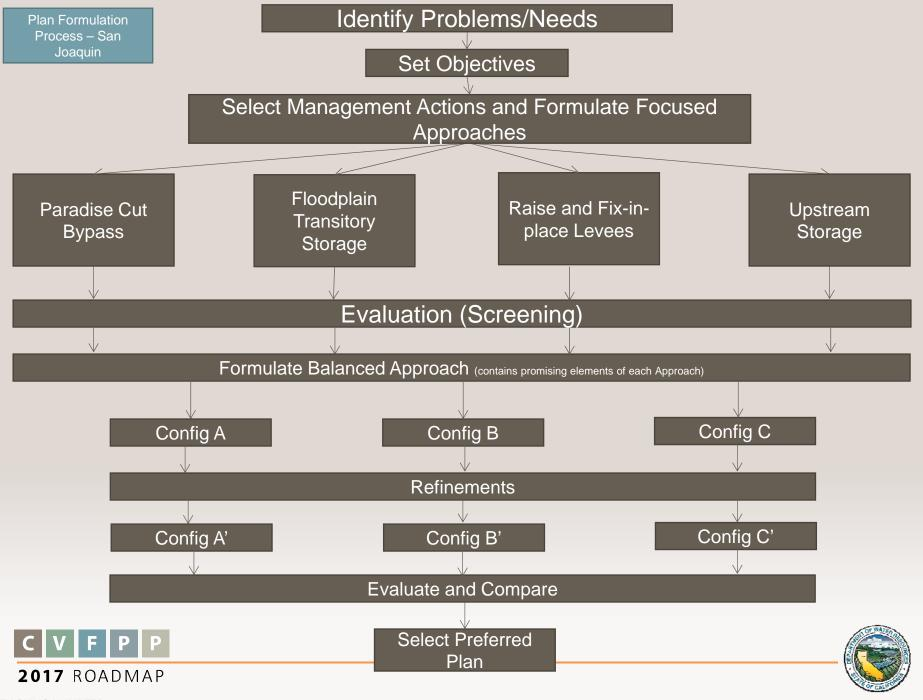


BWFS Purpose and Scope



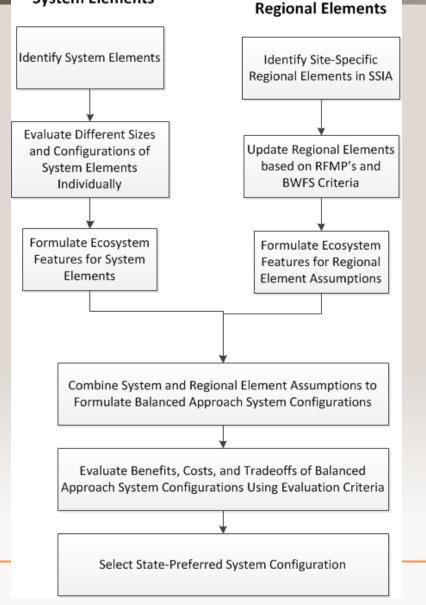
- Refine scale/location of system element and integrate environmental conservation
- Evaluate systemwide hydraulic and economic benefits/ impacts, and ecosystem restoration opportunities
- Inform the 2017 CVFPP update and CVFPP Finance Plan





[TRACKING NUMBER]

SJ BWFS System Configuration Development Process



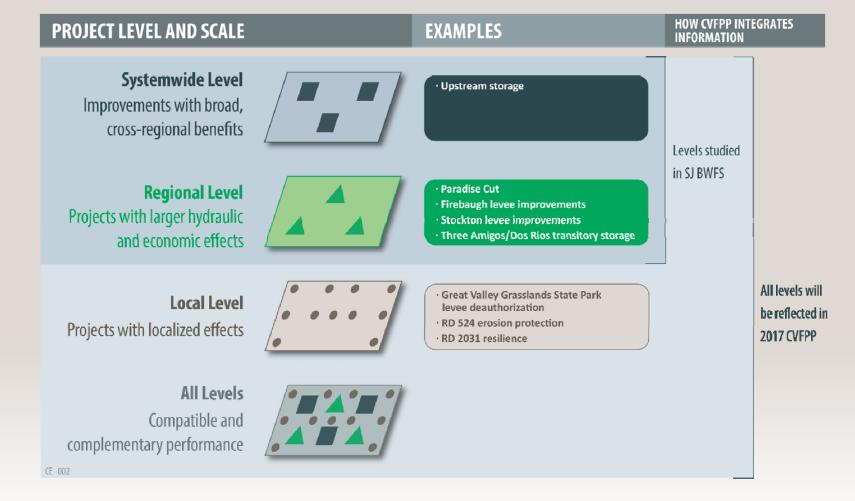


[TRACKING NUMBER]

C V F P P

2017 ROADMAP

Scale of San Joaquin Basin-Wide Feasibility Study







[TRACKING NUMBER]